2009

Preliminary Summary



Davenport NEW City of Davenport 12/7/2009

CONTENTS

Davenport NEW Overview
A Note About the Data
Baseline Data Maps9
Themes from Davenport NEW Workshops19
Davenport NEW Workshop Comments
Planning Area 1 Workshop Comments
Planning Area 2 Workshop Comments
Planning Area 3 Workshop Comments
Planning Area 4 Workshop Comments
Planning Area 5 Workshop Comments
Planning Area 6 Workshop Comments
Planning Area 7 Workshop Comments
Planning Area 8 Workshop Comments
Planning Area 9 Workshop Comments
Planning Area 10 Workshop Comments
Planning Area 11 Workshop Comments
Planning Area 12 Workshop Comments
Planning Area 13 Workshop Comments
Table 1: Population Change 1990-2000 5
Table 2: Housing Occupancy Changes 1990-2000 6
Table 3: Property Condition Issue Change 2005-2008 7
Table 4: Housing Conditions 2007
Table 5: Street Rehabilitation
Figure 1: Total Population Change 1990-2000
Figure 2: Occupied Housing Change 1990-200010
Figure 3: Owner-Occupied Housing Change 1990-200011
Figure 4: 2007 Foreclosures
Figure 5: 2008 Foreclosures
Figure 6: Household Income Less than \$15,000 Change 1990-2000
Figure 7: Household Income between \$15,000 and \$30,000 Change 1990-2000
Figure 8: Household Income between \$30,000-\$60,000 Change 1990-200014
Figure 9: Household Income greater than \$60,000 Change 1990-200014
Figure 10: Public Safety Calls Change 2005-200815
Figure 11: Public Safety Calls-Violent Change 2005-2008
Figure 12: Public Safety Calls-Property Change 2005-200816

Figure 14: 2008 Community Survey - Neighborhood Safety - Day17Figure 15: 2008 Community Survey - Neighborhood Safety - Night18Figure 16: Planning Area 1 NEW Workshop Issues22Figure 17: Planning Area 2 NEW Workshop Issues24Figure 18: Planning Area 3 NEW Workshop Issues26Figure 19: Planning Area 4 NEW Workshop Issues28Figure 20: Planning Area 5 NEW Workshop Issues30Figure 21: Planning Area 6 NEW Workshop Issues30Figure 22: Planning Area 7 NEW Workshop Issues32Figure 23: Planning Area 8 NEW Workshop Issues34Figure 24: Planning Area 8 NEW Workshop Issues36Figure 25: Planning Area 9 NEW Workshop Issues38Figure 26: Planning Area 10 NEW Workshop Issues38Figure 27: Planning Area 10 NEW Workshop Issues40Figure 27: Planning Area 11 NEW Workshop Issues42Figure 26: Planning Area 11 NEW Workshop Issues42Figure 27: Planning Area 13 NEW Workshop Issues44Figure 28: Planning Area 13 NEW Workshop Issues44Figure 29: Workshop Participants Discussing Transportation49Figure 30: Workshop Participants Talking with Parks Staff51Figure 31: Workshop Participants Browsing Resource Materials54	Figure 13: 2008 Community Survey - Davenport Safety	17
Figure 15: 2008 Community Survey - Neighborhood Safety - Night.18Figure 16: Planning Area 1 NEW Workshop Issues22Figure 17: Planning Area 2 NEW Workshop Issues24Figure 18: Planning Area 3 NEW Workshop Issues26Figure 19: Planning Area 4 NEW Workshop Issues28Figure 20: Planning Area 5 NEW Workshop Issues30Figure 21: Planning Area 6 NEW Workshop Issues32Figure 22: Planning Area 7 NEW Workshop Issues32Figure 23: Planning Area 7 NEW Workshop Issues34Figure 23: Planning Area 8 NEW Workshop Issues36Figure 24: Planning Area 9 NEW Workshop Issues36Figure 25: Planning Area 10 NEW Workshop Issues38Figure 26: Planning Area 11 NEW Workshop Issues42Figure 27: Planning Area 12 NEW Workshop Issues42Figure 28: Planning Area 13 NEW Workshop Issues44Figure 29: Workshop Participants Discussing Transportation49Figure 30: Workshop Participants Talking with Parks Staff51Figure 31: Workshop Participants Browsing Resource Materials54		
Figure 17: Planning Area 2 NEW Workshop Issues24Figure 18: Planning Area 3 NEW Workshop Issues26Figure 19: Planning Area 4 NEW Workshop Issues28Figure 20: Planning Area 5 NEW Workshop Issues30Figure 21: Planning Area 6 NEW Workshop Issues32Figure 22: Planning Area 7 NEW Workshop Issues34Figure 23: Planning Area 8 NEW Workshop Issues36Figure 24: Planning Area 9 NEW Workshop Issues38Figure 25: Planning Area 10 NEW Workshop Issues40Figure 26: Planning Area 11 NEW Workshop Issues42Figure 27: Planning Area 12 NEW Workshop Issues44Figure 28: Planning Area 13 NEW Workshop Issues46Figure 29: Workshop Participants Discussing Transportation49Figure 30: Workshop Participants Talking with Parks Staff51Figure 31: Workshop Participants Browsing Resource Materials54		
Figure 17: Planning Area 2 NEW Workshop Issues24Figure 18: Planning Area 3 NEW Workshop Issues26Figure 19: Planning Area 4 NEW Workshop Issues28Figure 20: Planning Area 5 NEW Workshop Issues30Figure 21: Planning Area 6 NEW Workshop Issues32Figure 22: Planning Area 7 NEW Workshop Issues34Figure 23: Planning Area 8 NEW Workshop Issues36Figure 24: Planning Area 9 NEW Workshop Issues38Figure 25: Planning Area 10 NEW Workshop Issues40Figure 26: Planning Area 11 NEW Workshop Issues42Figure 27: Planning Area 12 NEW Workshop Issues44Figure 28: Planning Area 13 NEW Workshop Issues46Figure 29: Workshop Participants Discussing Transportation49Figure 30: Workshop Participants Talking with Parks Staff51Figure 31: Workshop Participants Browsing Resource Materials54	Figure 16: Planning Area 1 NEW Workshop Issues	22
Figure 18: Planning Area 3 NEW Workshop Issues26Figure 19: Planning Area 4 NEW Workshop Issues28Figure 20: Planning Area 5 NEW Workshop Issues30Figure 21: Planning Area 6 NEW Workshop Issues32Figure 22: Planning Area 7 NEW Workshop Issues34Figure 23: Planning Area 8 NEW Workshop Issues36Figure 24: Planning Area 9 NEW Workshop Issues38Figure 25: Planning Area 10 NEW Workshop Issues40Figure 26: Planning Area 11 NEW Workshop Issues42Figure 27: Planning Area 12 NEW Workshop Issues44Figure 28: Planning Area 13 NEW Workshop Issues46Figure 29: Workshop Participants Discussing Transportation49Figure 30: Workshop Participants Talking with Parks Staff51Figure 31: Workshop Participants Browsing Resource Materials54		
Figure 20: Planning Area 5 NEW Workshop Issues30Figure 21: Planning Area 6 NEW Workshop Issues32Figure 22: Planning Area 7 NEW Workshop Issues34Figure 23: Planning Area 8 NEW Workshop Issues36Figure 24: Planning Area 9 NEW Workshop Issues38Figure 25: Planning Area 10 NEW Workshop Issues40Figure 26: Planning Area 11 NEW Workshop Issues42Figure 27: Planning Area 12 NEW Workshop Issues44Figure 28: Planning Area 13 NEW Workshop Issues46Figure 29: Workshop Participants Discussing Transportation49Figure 30: Workshop Participants Talking with Parks Staff51Figure 31: Workshop Participants Browsing Resource Materials54		
Figure 21: Planning Area 6 NEW Workshop Issues32Figure 22: Planning Area 7 NEW Workshop Issues34Figure 23: Planning Area 8 NEW Workshop Issues36Figure 24: Planning Area 9 NEW Workshop Issues38Figure 25: Planning Area 10 NEW Workshop Issues40Figure 26: Planning Area 11 NEW Workshop Issues42Figure 27: Planning Area 12 NEW Workshop Issues44Figure 28: Planning Area 13 NEW Workshop Issues46Figure 29: Workshop Participants Discussing Transportation49Figure 30: Workshop Participants Browsing Resource Materials54		
Figure 21: Planning Area 6 NEW Workshop Issues32Figure 22: Planning Area 7 NEW Workshop Issues34Figure 23: Planning Area 8 NEW Workshop Issues36Figure 24: Planning Area 9 NEW Workshop Issues38Figure 25: Planning Area 10 NEW Workshop Issues40Figure 26: Planning Area 11 NEW Workshop Issues42Figure 27: Planning Area 12 NEW Workshop Issues44Figure 28: Planning Area 13 NEW Workshop Issues46Figure 29: Workshop Participants Discussing Transportation49Figure 30: Workshop Participants Browsing Resource Materials54	Figure 20: Planning Area 5 NEW Workshop Issues	30
Figure 22: Planning Area 7 NEW Workshop Issues34Figure 23: Planning Area 8 NEW Workshop Issues36Figure 24: Planning Area 9 NEW Workshop Issues38Figure 25: Planning Area 10 NEW Workshop Issues40Figure 26: Planning Area 11 NEW Workshop Issues42Figure 27: Planning Area 12 NEW Workshop Issues44Figure 28: Planning Area 13 NEW Workshop Issues46Figure 29: Workshop Participants Discussing Transportation49Figure 30: Workshop Participants Talking with Parks Staff51Figure 31: Workshop Participants Browsing Resource Materials54		
Figure 23: Planning Area 8 NEW Workshop Issues36Figure 24: Planning Area 9 NEW Workshop Issues38Figure 25: Planning Area 10 NEW Workshop Issues40Figure 26: Planning Area 11 NEW Workshop Issues42Figure 27: Planning Area 12 NEW Workshop Issues44Figure 28: Planning Area 13 NEW Workshop Issues46Figure 29: Workshop Participants Discussing Transportation49Figure 30: Workshop Participants Talking with Parks Staff51Figure 31: Workshop Participants Browsing Resource Materials54		
Figure 25: Planning Area 10 NEW Workshop Issues40Figure 26: Planning Area 11 NEW Workshop Issues42Figure 27: Planning Area 12 NEW Workshop Issues44Figure 28: Planning Area 13 NEW Workshop Issues46Figure 29: Workshop Participants Discussing Transportation49Figure 30: Workshop Participants Talking with Parks Staff51Figure 31: Workshop Participants Browsing Resource Materials54	Figure 23: Planning Area 8 NEW Workshop Issues	36
Figure 26: Planning Area 11 NEW Workshop Issues42Figure 27: Planning Area 12 NEW Workshop Issues44Figure 28: Planning Area 13 NEW Workshop Issues46Figure 29: Workshop Participants Discussing Transportation49Figure 30: Workshop Participants Talking with Parks Staff51Figure 31: Workshop Participants Browsing Resource Materials54	Figure 24: Planning Area 9 NEW Workshop Issues	38
Figure 27: Planning Area 12 NEW Workshop Issues	Figure 25: Planning Area 10 NEW Workshop Issues	40
Figure 28: Planning Area 13 NEW Workshop Issues	Figure 26: Planning Area 11 NEW Workshop Issues	42
Figure 29: Workshop Participants Discussing Transportation	Figure 27: Planning Area 12 NEW Workshop Issues	44
Figure 30: Workshop Participants Talking with Parks Staff51 Figure 31: Workshop Participants Browsing Resource Materials	Figure 28: Planning Area 13 NEW Workshop Issues	46
Figure 31: Workshop Participants Browsing Resource Materials	Figure 29: Workshop Participants Discussing Transportation	49
	Figure 30: Workshop Participants Talking with Parks Staff	51
Figure 32: City-wide Workshop Issues	Figure 31: Workshop Participants Browsing Resource Materials	54
	Figure 32: City-wide Workshop Issues	55

DAVENPORT NEW OVERVIEW

Davenport Neighborhood Empowerment & Wellness (NEW) process grew out of the Davenport 2025 Comprehensive Plan and the Davenport Action Initiative (DAI). The Davenport 2025 Comprehensive Plan identified neighborhoods as the building blocks of the City. The DAI involved many City residents to identify what the City was doing well. Several working groups were formed out of the DAI. One of those groups lobbied the City of Davenport into creating a position for a neighborhood liaison. In 2007, the City hired a Neighborhood Services Specialist. The role of this position was to enhance the development of neighborhood organizations and serve as a liaison between the City and neighborhoods.

At the same time, Alderman William "Bill" Boom kicked off the 3rd Ward Action Team (3AT). The vision for 3AT was to "combine the best of citizen involvement with the dedication of city staff to capitalize on opportunities and tackle issues facing the 3rd Ward. 3AT will benchmark existing conditions, implement neighborhood plans, and leverage public/private resources to generate sustainable positive change and create programs to improve the livability in the 3rd Ward and the entire community." 3AT worked to identify best practices in neighborhood organizing and service delivery.

The 2008 Community Survey performed by the ETC Institute, rated the City's performance in the level of public involvement in decision making as "fair." A majority of respondants identified that public involvement and information about City services were the two communication issues that should receive the most emphasis over the next two years. Davenport NEW will provide additional avenues for the City to improve in these two forms of communication.

Davenport NEW was developed using the information gained through 3AT. This included aspects of the neighborhood wellness program from Champaign, Illinois, and the neighborhood recognition program from Des Moines, Iowa. Davenport NEW is a process for empowering neighborhoods, enhancing City service delivery, and improving the wellness of the City.

The City of Davenport was divided into 13 Planning Areas to facilitate the Davenport NEW process. The boundaries were established following US Census boundaries to ensure long-term data continuity. Data from the 1990 and 2000 Censuses, the Davenport Police Department, the Community Services Division of the Davenport Fire Department, the Public Works Department, and the Community Planning & Economic Development Department were used to establish a baseline data set for each Planning Area.

The City held 14 Davenport NEW workshops throughout the City between July and September 2009. During these meetings, particpants were asked to participate in "Planning Area Cafes" with City staff. Each Café table had a map of the Planning Area and participants were encouraged to mark, write, and draw on the maps to identify issues within the area. A summary of all of the comments from each Workshop and a map showing the "mapable" issues follows each Planning Area Summary.

As Davenport NEW moves forward a "wellness rating" for each area will be identified. This wellness rating will include quantitative data already collected and qualitative data obtained through the Davenport NEW Workshops.

This report represents the first of what will be an on-going series of reports to document the Davenport NEW process and the results of the efforts that arise from the NEW process.

A NOTE ABOUT THE DATA

The data presented within this report have been drawn from a variety of sources. Data from the 1990 and 2000 Censuses were used to provide an overview of the demographic changes within each area, when the 2010 Census data becomes available, it will be incorporated as well. Data from the Police, Fire, Public Works, and Community Planning & Economic Development Departments were used to provide short-term trends of changes within each planning area. This data is summarized in the following tables.

POPULATION

Population data shows whether a Planning Area is growing, shrinking, or stationary. Sub-population change shows how the make-up of the Planning Area is changing.

Three population trends are examined: the total population change between 1990 and 2000, the change in the non-white population, and the change in the Hispanic population. The Census changed the race categories between 1990 and 2000 so compairsons beyond minority and non-minority are difficult. The Census category for Hispanic was present in both 1990 and 2000.

· · · ·	on Change 1990-200			
Population	Planning Area	Total	Minority	Hispanic
	1	-5%	125%	42%
	2	3%	43%	52%
	3	-2%	18%	43%
	4	2%	99%	65%
	5	-3%	201%	108%
% Change	6	-<1%	50%	63%
har	7	-5%	49%	55%
0 %	8	3%	103%	39%
	9	-7%	79%	97%
	10	27%	18%	40%
	11	11%	64%	87%
	12	3%	52%	64%
	13	50%	140%	150%
%City Change		3%	55%	59%

Table 1: Population Change 1990-2000

HOUSING

The Census categorizes households by wheterh they are rental or owner-occupied. A housing unit is a house, an apartment, mobile home, or a trailor. A housing unit may have a group of rooms or a single room occupied as living quarters. Occupants of a housing unit may be a single family, one person living alone, two or more families living together, or any other group of related or unrelated persons who share living arrangements. A housing unit is occupied if it is the current residence of a person or group of persons living in it at the time of the Census, or if the occupants are temporarily absent from the residece for two months or less (for example on vacation or business).

The change of housing tenure in the area shows the general composition of housing occupation within each Planning Area. Tenure change can also show how the area is building or growing. If more households are moving into the area, increasing rental or owner-occupied units would be expected.

Housing tenure is important to measure because housing provides people with shelter and a grounded place within an area.

A housing unit is owner-occupied if the owner or co-owner lives within the unit regardless of whether the unit is mortgaged or not fully paid for. A housing unit is renter-occupied if it is rented for cash rent or occupied without payment of cash rent. Renter-occupied units also include life care or assisted living support arrangements.

Table 2: Housing Occupancy Changes 1990-2000

Household Tenure	Planning Area	Occupied	Owner	Renter	% Renter
(Renter/ Owner)					
	1	-4%	+<1%	-15%	-10%
	2	-1%	10%	-7%	-6%
	3	-3%	7%	-9%	-6%
	4	-3%	+<1%	-9%	-6%
	5	+<1%	2%	-7%	-9%
ge	6	5%	7%	+<1%	-3%
har	7	-1%	4%	-15%	-14%
% Change	8	6%	15%	-10%	-15%
	9	-2%	-<1%	-7%	-5%
	10	9%	23%	-12%	-20%
	11	16%	33%	-19%	-28%
	12	5%	17%	-5%	-9%
	13	59%	57%	64%	3%
% City Change		5%	76%	-40%	-43%

PROPERTY CONDITIONS

The Community Services Division (CSD) of the Fire Department is charged with inspecting rental properties. The property conditions for this preliminary dataset were drawn from CSD. Complaints reflect calls to CSD for property condition issues. Rental issues arise from the inspection of rental properties.

The change in the number of complaints received by CSD and the change in the number of rental property issues for each Planning Area were compared to the change for the City.

Table 3: Property Condition Issue Change 2005-2008

Property Conditions	Planning Area	Complaints	Rental Issues
	1	-36%	100%
	2	1%	-62%
	3	44%	88%
	4	41%	100%
	5	81%	-100%
Change	6	-20%	100%
har	7	150%	40%
O %	8	227%	100%
	9	-14%	-100%
	10	300%	0%
	11	43%	-100%
	12	-18%	-100%
	13	200%	-100%
% City Change		20%	-15%

HOUSING CONDITIONS

The housing condition information was gathered in 2007 as part of a Housing Needs Assessment for Scott County.

The housing stock of each planning area was surveyed and categorized by different condition levels:

- **GOOD** No obvious wear, missing elements, or need for cosmetic attention
- **FAIR** Needs some sort of maintenance; at the high end of this level, needs cosmetic attention (repainting), and at the low end of the level needs routine repair
- **POOR** Needs major repair and/or replacement of components

The housing conditions show the general condition of the housing stock in each planning area. The housing conditions also reflect the overall property values of an area.

Housing Conditions	Planning Area	Dilapidated	Poor	Fair	Good
	1	2%	14%	62%	22%
	2	2%	41%	48%	9%
	3	<1%	13%	67%	19%
	4	0%	14%	71%	15%
	5	0%	19%	65%	15%
Lea L	6	0%	4%	64%	32%
% in Area	7	0%	<1%	89%	10%
% ii	8	0	<1%	27%	72%
	9	0%	29%	71%	0%
	10	0%	0%	18%	82%
	11	0%	0%	14%	86%
	12	0%	0%	13%	87%
	13	0%	0%	0%	100%
% in City		<1%	12%	51%	36%

Table 4: Housing Conditions 2007

STREETS

In each planning area, the amount of miles of streets was calculated. The number of miles rehabbed in each planning area from 2000-2008 was calculated and then divided by the total number of streets to figure the percent of miles recently updated. The City of Davenport has 520 miles of streets. Between 2000 and 2008, 13% of the City's streets were rehabbed.

Table 5: Street Rehabilitation						
Streets		% of City Streets in	% of Area Streets	% of City's Streets Rehabbed in Area		
		Area	Rehabbed			
	1	13%	6%	6%		
	2	7%	11%	19%		
	3	7%	12%	22%		
	4	6%	12%	26%		
	5	6%	11%	23%		
	6	7%	11%	21%		
	7	6%	11%	24%		
	8	9%	3%	4%		
	9	5%	5%	11%		
	10	5%	5%	12%		
	11	10%	6%	8%		
	12	11%	11%	13%		
	13	10%	<1%	1%		

Table 5: Street Rehabilitation

BASELINE DATA MAPS

The maps on the following pages show many of thequantitative data points to consider when establishing a baseline wellness prognosis. These maps include responses from the 2008 Davenport Community Survey performed by ETC Institute. The Community Survey provides a look at the perception of issues within each Planning Area that can be measured by data. The data shown within each map has been grouped so that each color represents 25% of the values. With 13 Planning Areas, each group should have at least 3 areas with one group having 4 areas. The lighter colored areas are generally at or above the overall City rate and the darker areas are below the overall City rate.

GENERAL POPULATION

Between 1990 and 2000, the population of Davenport grew by 3%. That growth was not evenly distributed within the City. Some areas grew more than the City and a few areas lost population. Figure 1 shows how the total population within each Planning Area changed between 1990 and 2000.

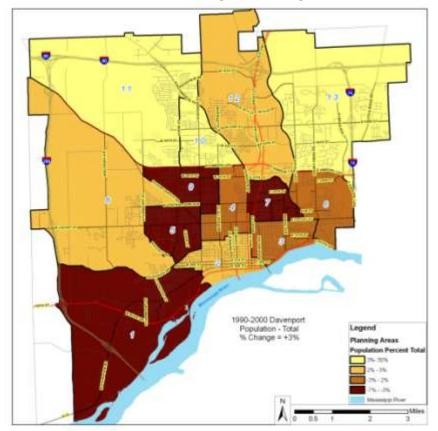


Figure 1: Total Population Change 1990-2000

HOUSING

There are three primary sets of data to examine related to housing. The first set of data is the change in occupied housing. Between 1990 and 2000, the City increased its occupied housing by 5%. This change would be due to the addition of housing units either through new construction, rehabilitation of unoccupied housing units, or conversion of buildings into housing. Figure 2 shows how this increase in occupied housing was distributed within the City.

The second set of data is the change in owner-occupied housing. Between 1990 and 2000, the City increased owner-occupied housing units by 76%. This change includes new housing units and the

conversion of housing units from rental to owner-occupied. Figure 3 shows how this increase in owner-occupied housing units was distributed within the City.

The final set of housing data is the impact of the national foreclosure crisis on housing within Davenport. In 2007 and 2008, there were 266 and 204 foreclosures of single-family homes within Davenport. As shown in Figures 4 & 5, the foreclosure crisis did not affect each Planning Area uniformly.

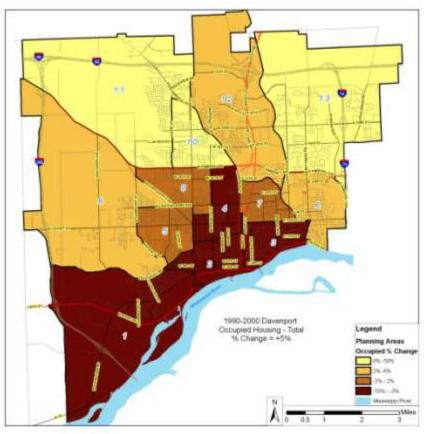


Figure 2: Occupied Housing Change 1990-2000

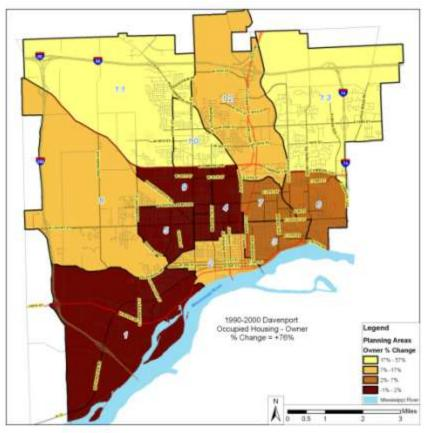


Figure 3: Owner-Occupied Housing Change 1990-2000

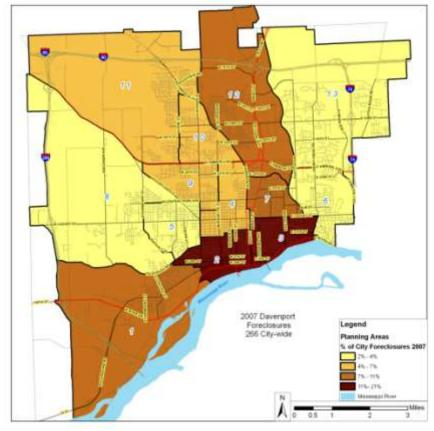


Figure 4: 2007 Foreclosures

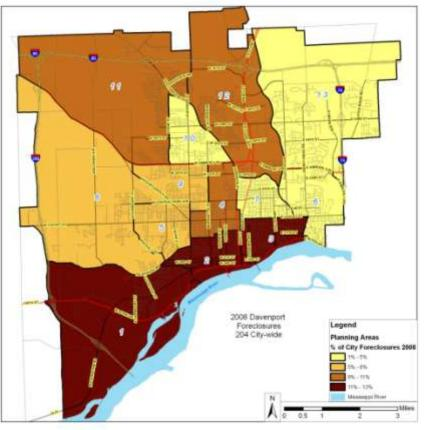


Figure 5: 2008 Foreclosures

HOUSEHOLD INCOME

The data for household income is divided into four catagories. The categories are less than \$15,000, \$15,000-\$30,000, \$30,000-\$60,000, and greater than \$60,000. The changes within these categories are shown in Figures 6-9. The City change for each category is identified in the figure. Overall incomes within the City grew between 1990 and 2000. This reflects the continued economic recovery from the farming collapse of the early 1980's.

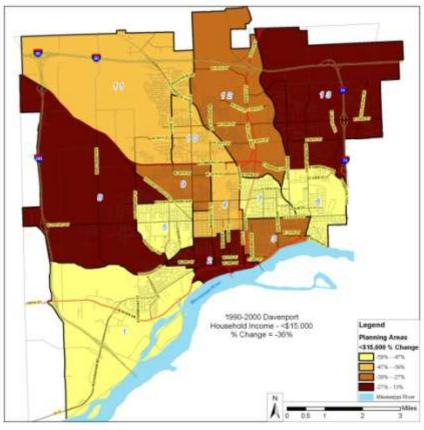


Figure 6: Household Income Less than \$15,000 Change 1990-2000

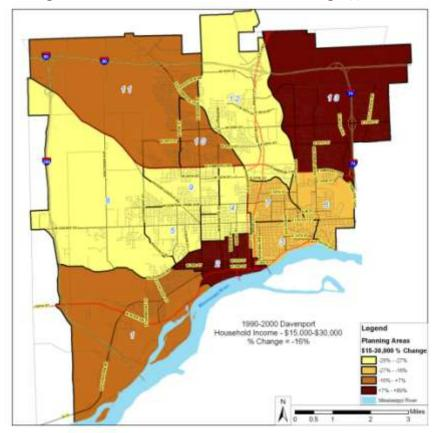


Figure 7: Household Income between \$15,000 and \$30,000 Change 1990-2000

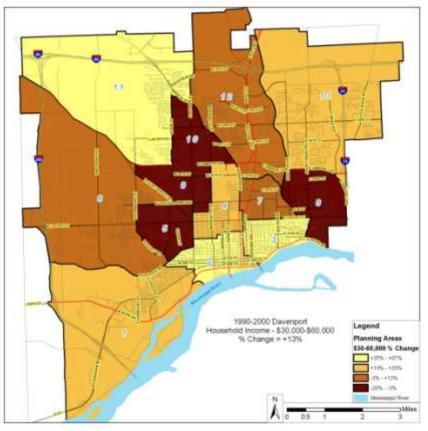


Figure 8: Household Income between \$30,000-\$60,000 Change 1990-2000

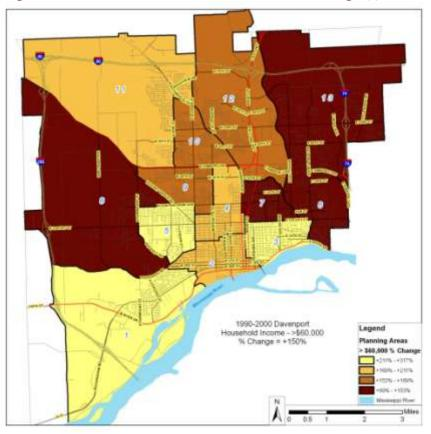


Figure 9: Household Income greater than \$60,000 Change 1990-2000

PUBLIC SAFETY

Between 2005 and 2008, the City had an overall decrease in public safety calls of 23%. Figure 10 shows the change in public safety calls for each area. The number of public safety calls for each area is broken down by violent and property crimes. Property crimes include all offenses of burglary, larceny-theft, motor vehicle theft, and arson. The object of property offenses is taking another persons' money or property, but no force or threat to the life of the victim(s). A violent crime is composed of four offenses including; homicide, rape, robbery, and aggravated assault. The change in violent calls and property calls also decreased 20% and 28% respectively. Figures 11 & 12 show the change in violent and property calls for each area.

The decreases in public safety calls are reflected in the 2008 Community Survey. Three questions from the Community Survey dealing with perceived safety are Q3a: I feel safe in the City of Davenport; Q3b: I feel safe in my neighborhood during the day; and Q3c: I feel safe in my neighborhood at night. The Community Survey asked respondants to rate each statement on a scale of 1-4 (with 1 being Strongly Disagree and 4 being Strongly Agree). Figures 13-15 show the responses by area for these three questions from the Community Survey.

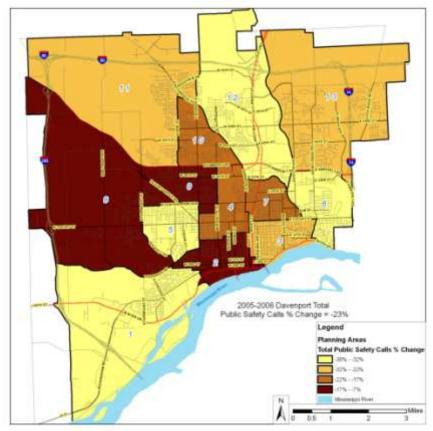


Figure 10: Public Safety Calls Change 2005-2008

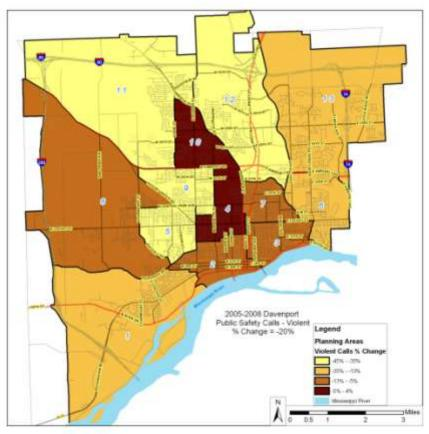


Figure 11: Public Safety Calls-Violent Change 2005-2008

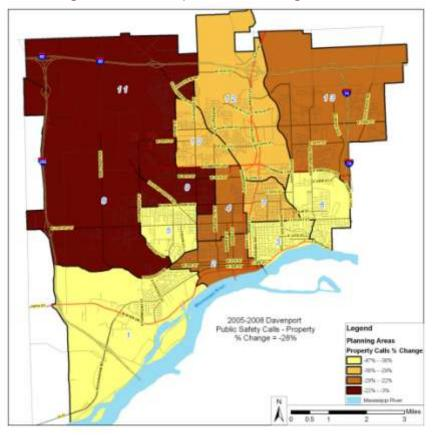


Figure 12: Public Safety Calls-Property Change 2005-2008

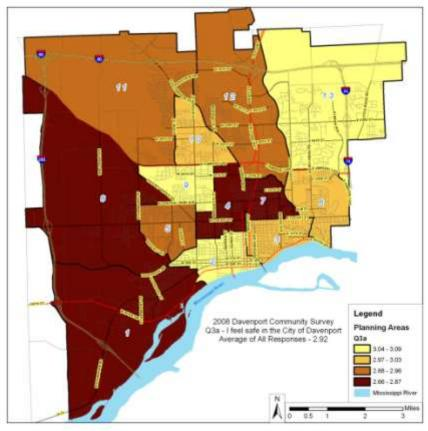


Figure 13: 2008 Community Survey - Davenport Safety

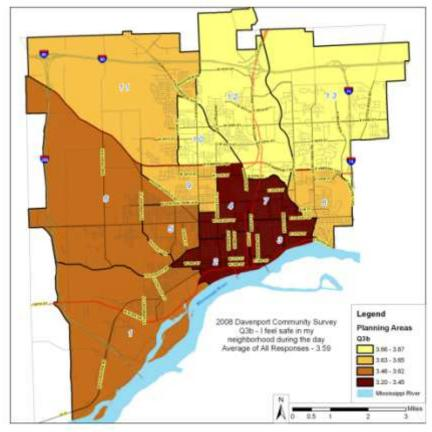


Figure 14: 2008 Community Survey - Neighborhood Safety - Day

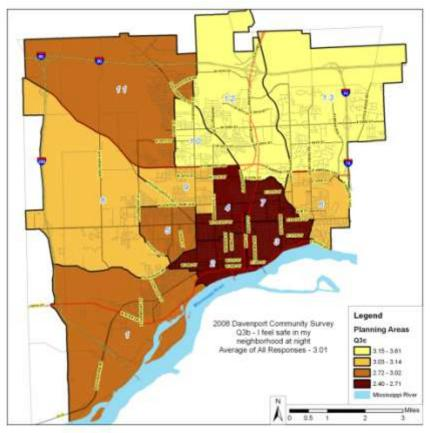


Figure 15: 2008 Community Survey - Neighborhood Safety - Night

THEMES FROM DAVENPORT NEW WORKSHOPS

The over 700 comments recorded through the 14 Davenport NEW Workshops can be grouped into 39 common themes.

PARKS THEMES IDENTIFIED

7 COMMON THEMES FROM 131 COMMENTS:

Expand facilities and services at existing parks

Keep up on maintanance at existing parks

Increase number of parks in newer and expanding areas of City

More neighborhood plantings in the medians, boulevards and at corners of major intersections Improve connectivity between the bike trails, existing parks, and future parks.

Increase support for year-round activities in parks. (Sledding, skating, XC skiing, etc)

Utilize empty lots in the city as community gardens at little or no cost to residents.

LIBRARY THEMES IDENTIFIED

9 COMMON THEMES FROM 153 COMMENTS

Hours: longer evening hours and better, information on which library is open late on what nights Desire for bookmobile, expanded home delivery, or library 'substations'

Expand collection: DVDs, fiction, non-fiction, audio books

Increase access and parking: bike paths, sidewalks, bus stops/shelters, parking downtown

Expand programs & services: youth, seniors, music, crafts, bookstore, and outreach

Expand "NetFlix" and "NetBoox" type system for putting items on reserve

Expand Special Collections: collection, outreach, geneology, and local history programs

Ensure technology is available and accessible by all and that on-line systems work properly

Mixed reviews on new location for children's section at Main library: security, noise, etc.

PUBLIC WORKS THEMES IDENTIFIED

9 COMMON THEMES FROM 173 COMMENTS

Stormwater issues throughout City

Alley conditions

Snow removal & piling snow in alleys and sidewalks

Sidewalks: older areas need them repaired; newer ares need them built

Street conditions: potholes, ruts, and sinkholes

Truck traffic restrictions

Pedestrian access issues with timing on lights at numerous intersections

Improve control of residential stormwater management practices

Ensure that street lighting throughout the city is adequate and functioning efficiently

CODE ENFORCEMENT THEMES IDENTIFIED

4 COMMON THEMES FROM 47 COMMENTS

Increase proactive code enforcement/increase "eyes-on-street" to identify issues before they become problems

Investigate exterior property maintenance code

Tie code enforcement to rehab assistance programs

Increase landlord and tenant education to make better neighbors

PUBLIC SAFETY & NEIGHBORHOOD ORGANIZING THEMES IDENTIFIED

5 COMMON THEMES FROM 93 COMMENTS

Speeding throughout City

Many people run stop signs and red lights

Extra patrols requested in Vander Veer, Coventry subdivision, and Schalk's & Oakbrook subdivisions Build capacity in neighborhoods by providing more tools and resources that help neighborhoods to organize

Coordinate neighborhood improvements to provide for safer routes to school

TRANSPORTATION THEMES IDENTIFIED

5 COMMON THEMES FROM 152 COMMENTS

On street parking issues: meters downtown and narow streets elsewhere

Sidewalks: older areas need them repaired; newer ares need them built

Visibility and traffic control at numerous intersections

Public transit: hours, routes, frequency

Expand bike/walk trails throughout City; focus on connecting residential areas with services

DAVENPORT NEW WORKSHOP COMMENTS

During the summer of 2009, the City held a series of 14 Davenport NEW Workshops. One workshop was held in each of the Planning Areas with one final workshop during a Saturday Frieght House Farmers Market. The purpose of these workshops was to introduce the Davenport NEW process and gather qualitative data on the wellness of each area. The first workshop, held in Planning Area 2, followed a traditional public meeting format with City staff talking at the audience. Following this first workshop, the City changed the format of the meetings to include a brief introduction of Davenport NEW and an interactive Planning Area Café format where participants were asked to visit each of six "theme" tables. At each of these tables was a map of the Planning Area and City staff. Participants were encouraged to write, draw, and mark on the maps and talk with City staff.

The Davenport NEW Workshops drew 281 unduplicated participants, with a few participants attending multiple meetings. These participants provided over 700 comments that were recorded on the maps. This section provides a listing of the comments gathered through the workshops. These comments are presented by Planning Area and by the "theme" table where the comments were recorded. The "theme" tables were Parks, Library, Public Works, Transportation, Code Enforcement & Housing, and Public Safety & Neighborhood Organizing. Those comments that could be mapped or dealt with specific geographic locations are shown on the maps for each Planning Area throughout this section.

Workshop participation was directly related to the level of neighborhood organization. Those areas that have higher levels of neighborhood organization had much larger participation at the workshops. This finding shows the need to work with neighborhood groups to build capacity.

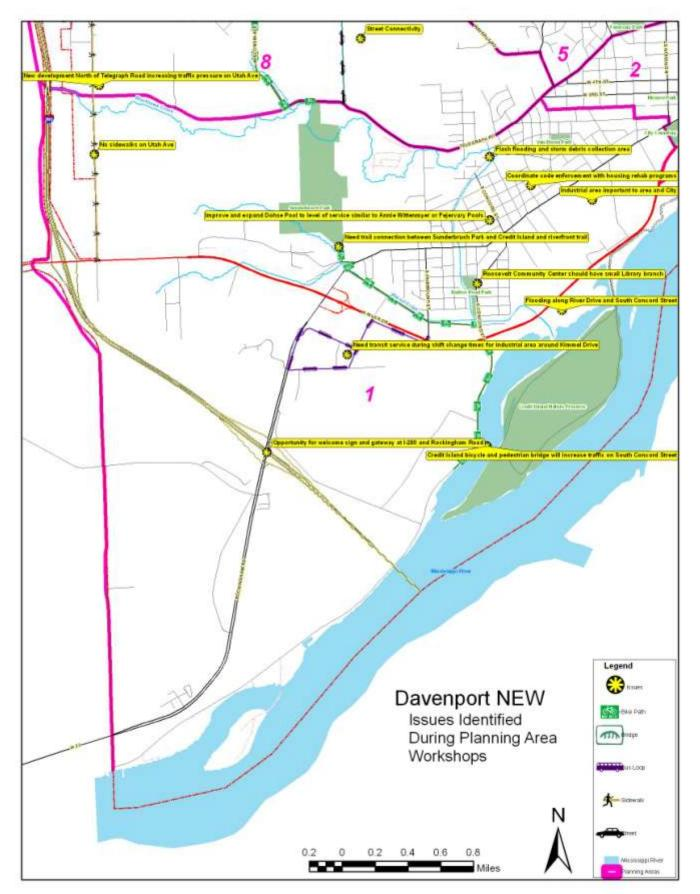


Figure 16: Planning Area 1 NEW Workshop Issues

PLANNING AREA 1 WORKSHOP COMMENTS

LIBRARY SERVICES

Drop box at HyVee (Rockingham); also at West H.S. Book mobile @ HyVee (Rockingham) with holds- Hours better Compliments

- + Hours
- + Fairmount
- + Prenotices
- + TV Series DVD
- + Reference staff

Connect schools catalogs to Davenport Public Libraries

Outside loitering at Main

Roosevelt Community Center Collection

More hours needed

Older workers need to be more friendly

PARKS AND RECREATION

Dohse Pool - Continue to maintain and fund, expand pool to family aquatic center (like Annie WIttenmyer and Fejervary Family Aquatic Center) Possible nature park at Sunderbruch Park Dredge slough back to like 1946 Boat ramp on Credit Island across from South Concord & Miller Ave intersection Put more bathrooms on Credit Island More mobile playgrounds Roosevelt Comm. Center- continue to maintain and fund, central a/c Credit Island needs better accessibility Signage – 15 miles an hour, slow down all transportation

Lodge bathrooms open?

More port-a-potties w/ handicapped accessibilities

Driving range?

Disc golf?

Need boat ramp/dock on calmer lagoon waters

WPA new plaque

Warming house rehabilitated

Pansy skating @ 2010

TRANSPORTATION

Possible location for Davenport gateway sign at Rockingham & I-280

Along River Dr at Schmidt Rd to S Concord, construct a road parallel to River that is raised 5 feet Put a berm at road entering Credit Island

Extend CitiBus service route around Kimmel Drive area during shift changes. Current service stops at Fairmount and River Dr, forcing workers using Citibus to walk along River Drive to the Industrial Park. Stop sign visibility issues- tree overgrowth can cover stop sign at Telegraph and Fairmount

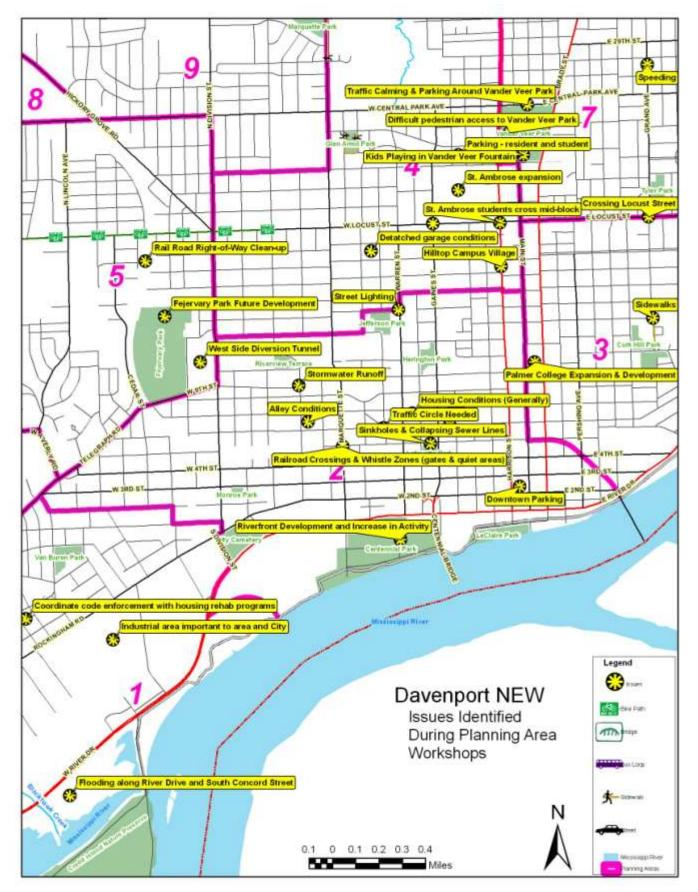


Figure 17: Planning Area 2 NEW Workshop Issues

HOUSING AND CODE ENFORCEMENT

Police substations with Fire Departments instead of being centrally located downtown. Keep the Cops in the neighborhoods. "Community policing" Internet connections- webcasts for briefings Solid waste collectors/other staff as agents for reporting violations- need more eyes on issues Alley debris- Proactive Infill design standards--- does the area need to be expanded? Old stable neighborhoods, no problems Coordination of maintenance complaints between CSD/Env. Etc w/ housing improvement programs Minimum maintenance ordinance, 70% of block saying a property needs maintenance (similar to 50% of the property owners who can call for alley improvements vs. City calling attention to it- the complaint comes from the neighbors Follow-up on resident complaints

PUBLIC WORKS

Electrical power outrages

Map high voltage power lines/ sub station/ grid network

Cut back all trees around or near:

Main High voltage power lines to substations

Secondary high-voltage power line grid network

Low voltage lines (telephone, cable, etc)

STREETS

Use concrete, not asphalt Clean out storm water drains Building extra salt storage building Buy extra salt Flash flooding- Black Hawk Creek Cut back and mulch trees and brush in max flash flood area Dig out width and depth of creek were needed Remove unused railroad bridge (it dams up trees and brush)

SUGGESTED NEEDS

Beautification along Rockingham corridor Repairs on Rockingham More small businesses in the area 1st St= Dead end street in bad condition At S Ohio Ave and Boies Ave, there has been a Barricade for 6 months On Pine St between Rockingham and W 2nd St, - No Heavy Truck Traffic Sign Orchard and Garden crowning of street does not allow water to drain Street repair needed on Kimmel Drive

PUBLIC SAFETY

Crime reduction Pass permanent moratorium on, and ordinances against Rental property Alcohol licenses

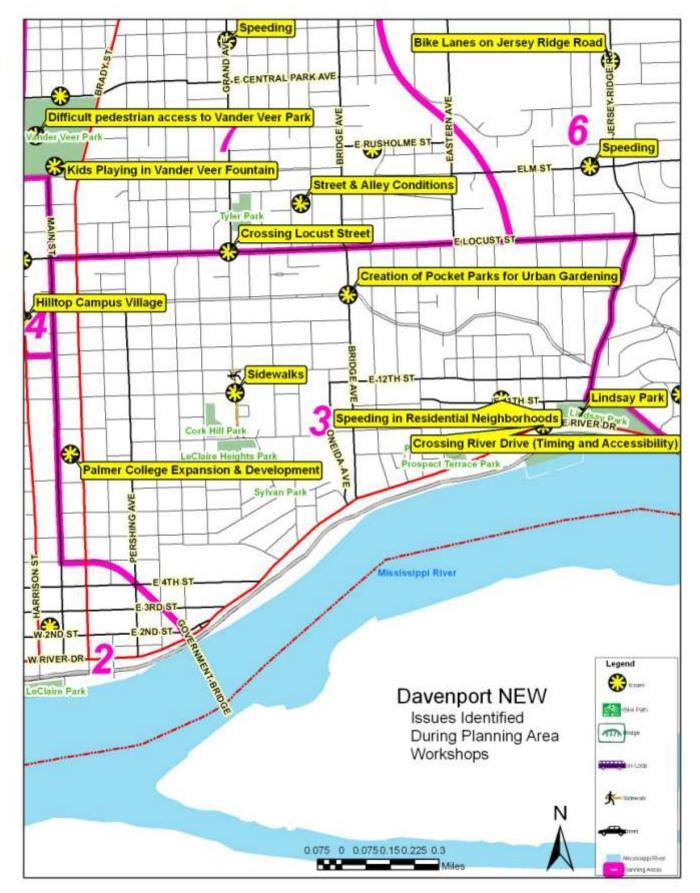


Figure 18: Planning Area 3 NEW Workshop Issues

26

High Density/low income housing Halfway houses Police-renter background check program Criminal Abatement/banishment

IT

Put all public maps and data bases online Maps: High voltage power grid Water lines Sewer lines Gas lines Fiber optic lines Crime reporting areas Wards Data base Lists Rental property Alcohol licenses Registered Child molesters Crime

PLANNING AREA 2 WORKSHOP COMMENTS

TRANSPORTATION

Sturdevant & 8th: stop sign needed 8th between Fillmore & Washington: has bad curb, alley washes out all the gravel into street Gates for at-grade railway crossings Vine, 6th, and Ash: traffic circle needed Vine & 5th: dead end sign needed 8th & Gaines: poor sight lines at intersection Alley south of 8th between Western & Ripley is washing out 13th & Scott: accidents because of poor lighting More parking near downtown library

PLANNING AREA 3 WORKSHOP COMMENTS

PARKS

Perry & 8th St - Need apts with urban garden LeClaire Hghts Park well maintained Kirkwood Blvd - more plantings Vander Veer Park - More music, movies, etc Like format of workshop Tyler Park - dog off leash? Grand & Kirkwood - develop park, SE corner Arlington Ct - plant in median Oneida & River Dr - plant

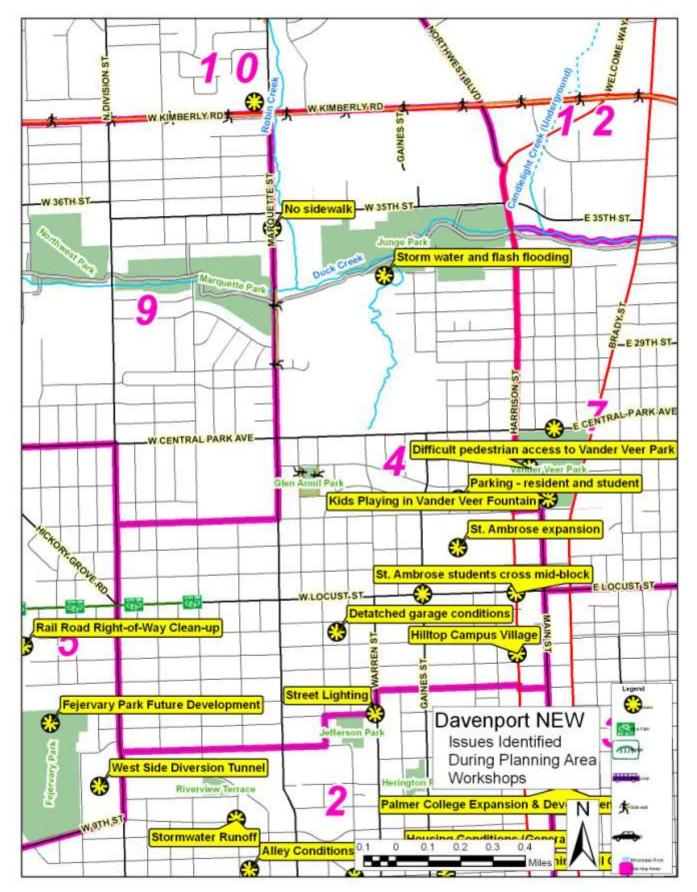


Figure 19: Planning Area 4 NEW Workshop Issues

28

Prospect Terrace Park - drugs Indian Springs - forgotten park Indian Springs or Spring St - bring back loop walkway around perimeter – leave trees in middle (area of trees that had gone around) Indian Springs - dead trees cleanup Indian Springs - make more visible Indian Springs - environmental education? West end of Upper Lindsay Park - as is (comfortable park) East end, Upper Lindsay - dog h2o good; more mulch, bog like areas in Lindsay Park Bike path, more lighting on path (east of Lindsay Park) - Bettendorf connection? Urban garden in boulevard and rain gardens? Interpretive education, natural springs, environmental education Old fire station, once open make sure funds there to maintain Accessibility for Indian Springs, remote and make more visible Proper signage identifying Prospect Park Info on when parks established Pocket parks in interior areas (in neighborhoods?) 7th & Farnham: Urban garden 5th & Brady: Urban garden Walkable connections to parks Why are we tearing down usable stuff to replace it with new? Dog park/run areas Receptacles for dog waste Good jobs in parks Railroad embankment/enhancement Indian Springs: Three-year-old sign, not landscaped (planter around sign?) Indian Springs: no equipment, center timber area maintenance LIBRARY Want Eastern Ave branch built closer to current population Want Eastern to use existing building Likes Main's accessibility Acoustics are poor (at Main?) Fiction selection is done well Don't like using Dewey system for CDs Need more computer time for writing papers/projects JAWS for computers

Net Library won't work to download

NEIGHBORHOOD ORGANIZING AND SAFETY

Pershing & Kirkwood: drug dealing Farnham ST between 10th & 14TH: speeding; tires slashed E 11th: speeding

TRANSPORTATION

Parking meters (esp. downtown) Safer pedestrian crossings esp. along Locust Historic walks from one neighborhood to another (East Village to Hilltop) Bus noise (decibel level too high)

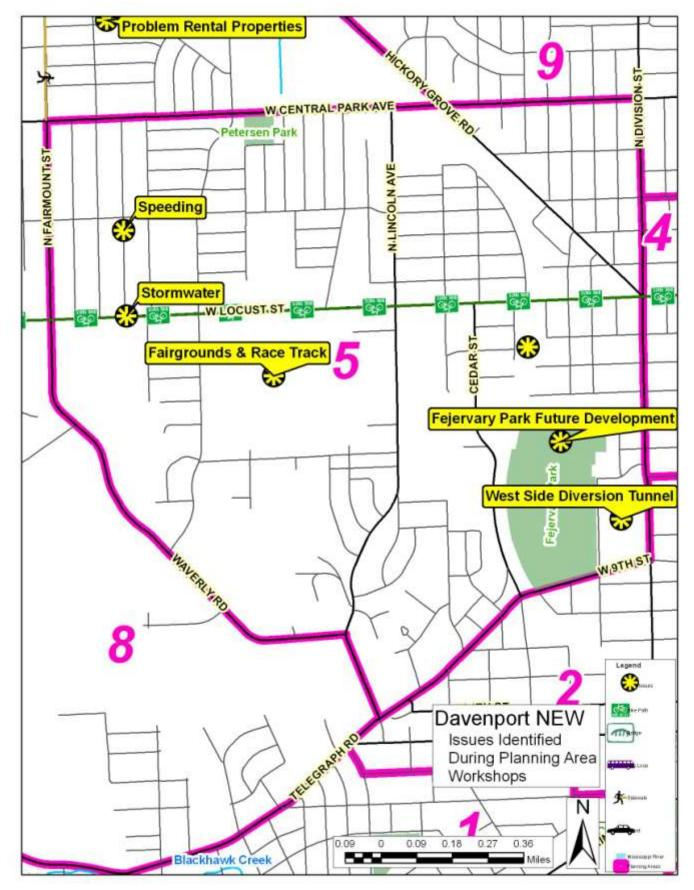


Figure 20: Planning Area 5 NEW Workshop Issues

30

Bike path is a plus! More bike connections to the riverfront Better happing Grand Ave between 10th & 13th: Bad sidewalks on east side Tremont & River Drive: timing too short for peds Mound St & River Dr: improve crossing Bus stops along River Dr problematic

PUBLIC WORKS

Washington & 13th **Repaving Duggleby** Snow removal complaint Woman on Oneida & East 14th St has issues with yard waste bag pick up Bridge Catch basins need cleaning Public education: Notify public of program to have drivers bring down garbage can Likes brick streets River Drive & E 3rd: needs landscaping River Drive between 4th & Federal: doesn't like block retaining wall 6th & Sylvan: Patch job in street made it uneven Charlotte St & Carey Ave: Grass torn up Sylvan Ave & Sylvan Ct: Potholes in alley Sylvan Ave & Sylvan Ct: Public education to have salt barrels for street not personal use Sylvan & E 10th: dirt washed out onto street/currently working on it Tremont Ave between E 10th & E 6th: Curbing broken from detour from waterpipe burst E 11th between Mississippi & Judson: Need to salt E 11th between Mississippi & Judson: No curbs on South side, should have been put in when road was put in E 11th & Judson: water pooling in intersection E 14th between Kuehl & Spring: catch basins need cleaning

Eastern & Locust: would like to have turn lanes reevaluated

PLANNING AREA 4 WORKSHOP COMMENTS

PARKS

Park Ambassador program

Signs around fountain, simple & direct, about no wading, no climbing, and a fine!

Give neighbors input about overlay district for Vandeveer, any city changes to park, allow input & feedback from neighbors first

Love the activities provided at Vandeveer

Neighborhood outreach, education, beautification

Fountain alternative

SE corner Vandeveer Park: add'l trash can needed

Add'l interior perimeter walk, separate runners from walkers

Dog fountain

When is the bandshell going to be built?

Ice at Vandeveer botanical park lagoon

31

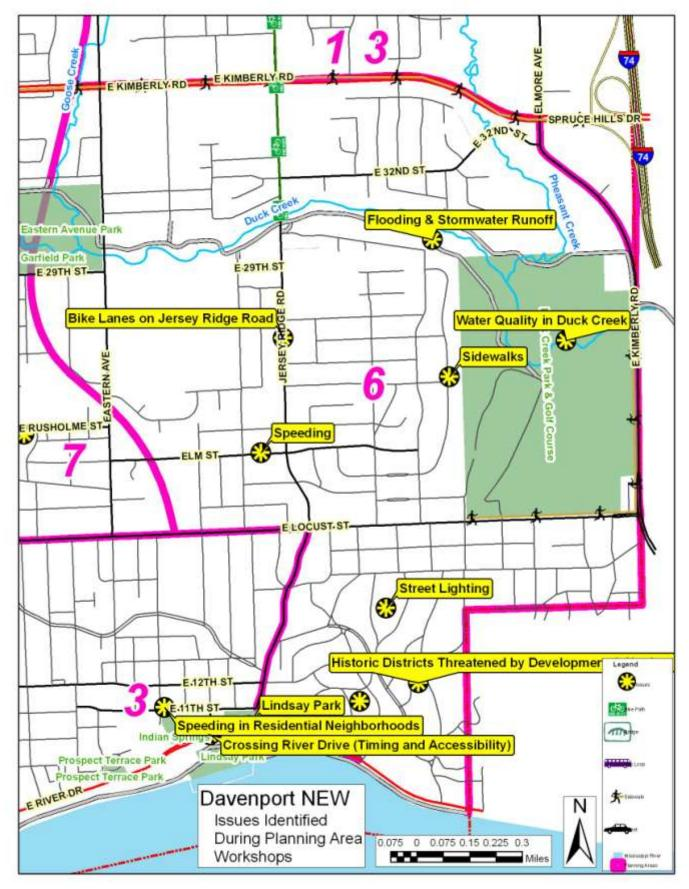


Figure 21: Planning Area 6 NEW Workshop Issues

Dog waste stations More "no climbing" signs on fountain Glen Armil Park: recreation trail or sidewalks on the perimeter, all four sides

LIBRARY

Likes/love Netflix concept of our DVDs

Somebody asked about Wi-Fi

Secure computers

Would like to have it open until 9/10 PM, Eastern/Main

Three people liked Fairmont

Helpful at Main St

Somebody mentioned Bookflix

Bookmobile

Fairmont St is a raceway, close to 55 mph

Make K's Merchandise into library

Closed circuit TV for Fairmont

Make Main more uplifting

Bookstore is great help; people come weekly to shop

Like children's program at Fairmont

"Libraries are great asset to community."

Main Library: always busy, always see people there

Parking downtown, concerned about it, agreed to tell us about it the next time she comes down

NEIGHBORHOOD ORGANIZING AND SAFETY

Gaines btw 16th & 17th: there is a problem house At the corner of Gaines & 16th, there is youth in the street Lillie Ave btw Locust & Lombard: parking Warren btw Locust & Lombard: speeding Gaines & Spalding: water in basement, believed to be from parking lots Alley btw Central Park & Dover and Harrison & Ripley: alley parking Harrison St: speeding Lombard btw Harrison & Brady: speeding Vander Veer Park: extra patrols, concern of criminal damage

CODE ENFORCEMENT

Over-occupancy Parking Crime issues Behavioral Debris Number of rentals Deteriorating garages

TRANSPORTATION

Need Marquette north to 53rd St Marquette btw Garfield & Duck Creek: needs a sidewalk Gaines & Spalding: on-street parking Gaines & Locust: longer cycle needed (streetlight?) Transit: hours of service, how to access, publicity

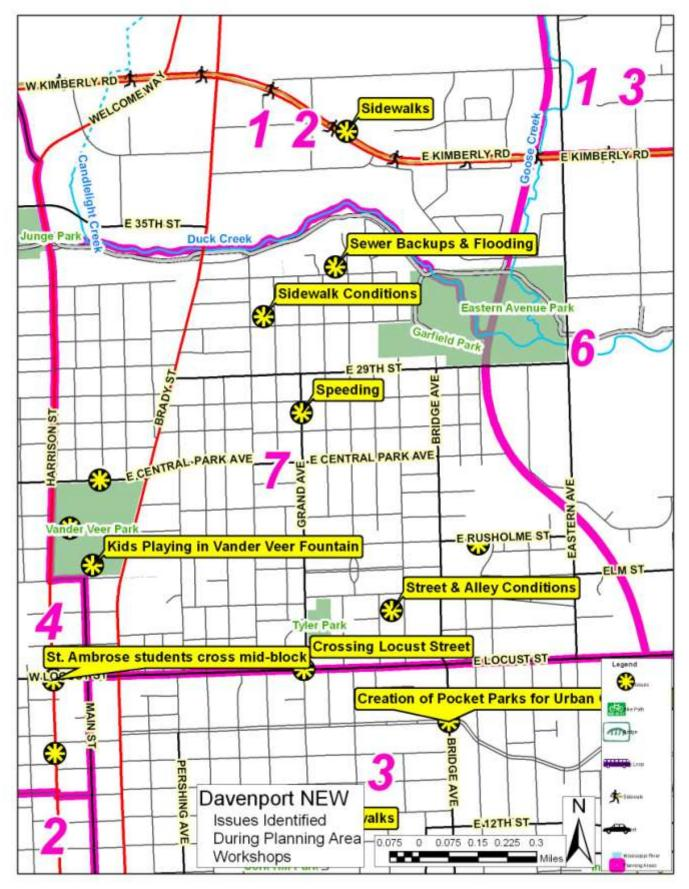


Figure 22: Planning Area 7 NEW Workshop Issues

E-W bike path connections Harrison btw Central Park & 12th: width & speed, need calming Brady btw Central Park & 12th: need calming Main & Lombard: bad crossing Speeding on Lombard Speeding on Main E 12 & Pershing: condition of property Marguette btw 15th & 16th: beer bus Gaines south of 11th is 35 mph, north of 11th is 30 mph, no signage Ambrose charges for student parking, that is why students park on streets Gaines just north of Locust: could reduce number of lights Gaines btw High & Lombard: needs evergreens for year-round landscaping Gaines & Lombard: better signage, don't park close to stop sign; doesn't want traffic light there; wants traffic calming Lombard & Lillie: people at Ambrose day car center park on street Marquette & Lombard: parking problems 2207 Ripley: 20 dollar charge by City to park in front of their house, does Ambrose tell students they pay for their parking space? Warren & Rusholme: stop signs at Rusholme, Ambrose students park Against the law to park habitually in front of your house? Alley btw Central Park & Rusholme: has high-speed drivers Alley btw Dover & Rusholme: impacted by St Vincent's Lombard & Harrison: cars drive too fast Rogolski Dr, south side Can students' cars be towed? PUBLIC WORKS Plowing alleys, street sweepers in alleys Alley High St to Elm, 1500-1600 block, gravel in alley Washington St btw 12th and 16th, sometimes snow route not done too fast Lillie Ave btw Lombard & High St and High St btw Lillie & Marguette: needs a slow sign, people go down alley to avoid stop light Myrtle btw Locust & Lombard: deep ruts in road, would like improvements 700 W Locust: snow on sidewalk W 17th btw Warren & Gaines: street repairs taking place 828 W 16th St: snow on sidewalk Bad alley North of Lombard btw Warren & Gaines No parking signs on Marquette btw 35th & Duck Creek In the general area of Marquette & Duck Creek: snow starts drainage sewer backup Western btw Hayes & 29th: sewer backups, would like to have fixed Western & Garfield: sump pump runs constantly, even if not raining Ripley & Dover: street material washing up 2300 Scott: alley needs repair Rusholme btw Ripley & Scott: huge dip in street Harrison & Rusholme: hole developing in street Around Vandeveer Park: ped right-of-way, speed limit/speed trap, speed camera at night, speed limit signs

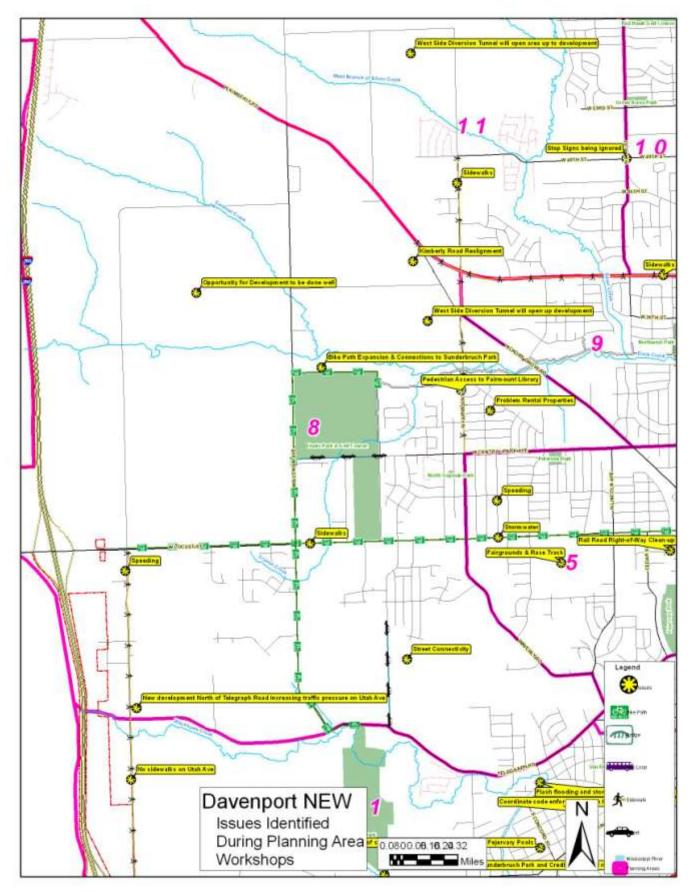


Figure 23: Planning Area 8 NEW Workshop Issues

PLANNING AREA 5 WORKSHOP COMMENTS

PARKS

Peterson Park: 12x18' shelter on order

Children's Village and Wilson Elementary use Peterson Park

Fejervary Zoo: what's next?

Is diversion tunnel going into Fejervary?

LIBRARY

Bookmobile, esp for those who can't get to library easily, neighborhood library

More help for patrons

Question about giving books to library, response is Yes, Friends of Library

Like audiobooks, but selection is slim on shelf

Leave cover out so see selection and put on reserve

More DVDs

Go to neighborhood block meetings to talk about programs

Like computers, Friends store, and ability to get books from other branches, libraries

Like teen programs

Parking is handy and people friendly

Drop off is tricky to get with car

Homebound not known by citizens

Meeting rooms available for public

Looking for volunteer opportunities: suggestion is Homebound driving

Asked about German materials, suggested AG at special collections

NEIGHBORHOOD ORGANIZING AND SAFETY

Pine & Newberry: increase in break ins

Lack of follow through by city ongoing issues

Grove & Crescent: rain runoff, need xter drain

Alley south of Pleasant St btw Cedar & Crescent: water freezing in alley during winter, water coming off a house

Trees along tracks need cutting regularly; trees are old and may fall on tracks and on homes – Safety Issue! W High School: speeding in area from high school kids, need patrol

TRANSPORTATION

Pine between Schricker & W 10th: parking on only one side of the street

N Howell between Locust & Hickory Grove: narrow street with parking on both sides

Denison & Clark: bus parks idling for 15-20 minutes

Bike racks on buses are good/welcome

Free bus pass/free weekends, get people to experience it

Bike lanes: too much put holes and junk in street

Buses: idling only in commercial areas

Locust: on-street bike lane and on main streets

Red light cameras: more at school locations

13th parking issues, room in front

Bike trail along west Locust is needed

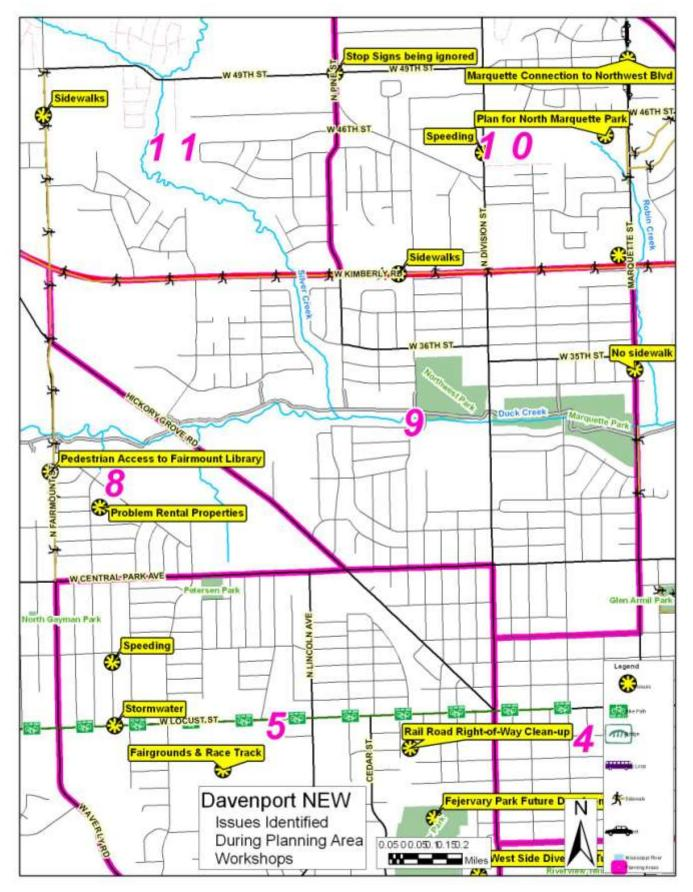


Figure 24: Planning Area 9 NEW Workshop Issues

Pine between 10th and 11th narrow; parking on only one side might be a good idea Look at improving visibility between downtowns across the river

PUBLIC WORKS

13th & Lincoln: storm drains were paved over
Along Lincoln/Waverly, south of 13th: possible erosion from runoff
Thornwood at Lincoln: curve and hill, and no salting
Fairgrounds: all around streets get muddy/dusty after rain, muddy/dusty after fair
2011 N Ohio Ave: exposed piping, fire hydrant
Michigan & Locust: flooding
Clark St north of Lombard: would like no heavy truck traffic; recycling truck speeding
318 Denison: discharge issue (rain water)
N Thornwood between Lombard & Central Park: recycling too full and speeding
3312 Colorado: Ice/water flowed from fiber optic, have issue with drainage
Hickory Grove & Creek: can bridge be widened?
Jebbens & Lombard: would like a sign saying "cross traffic does not stop"
Hickory Grove & Central Park: turning issue, can't turn left on to W Central Park, and no turn on red, two traffic lanes going at same time
Cedar & Central Park: dip is tough

PLANNING AREA 6 WORKSHOP COMMENTS

PUBLIC WORKS

Comments: Recycling preferred every week More free yard waste in spring (more than two weeks) Fall leaf pickup needs to run later (through November) due to our forested area/ravines Plow blocking to alleys with snow during winters No complaints from Forest Rd, south of Middle, like bulky waste pickup, our snow removal is great Great snow removal this past winter on McClellan and Middle We are able to get on snow routes easily I really like that you put salt barrel in alley of Crestwood so we can use it Need more time for free pickup of leaves in spring and fall Hill on McClellan needs to be clear—priority Between Elm and E Lombard (west of Jersey Ridge), abundance of alley garbage Better snow removal for Duggleby St E 29th Ct and E 28th Ct—drainage/flooding issues Forest Rd- flooding issues Fairhaven- snow on street, not on school route, delay removal All of the flooding affects sidewalks and roads Appreciate roadwork on Fairhaven and Forest At the corner of Locust and Lorton Ave—POTHOLES Questions: How long until new trash trucks are paid for? Will the fees ever be lowered? - When?

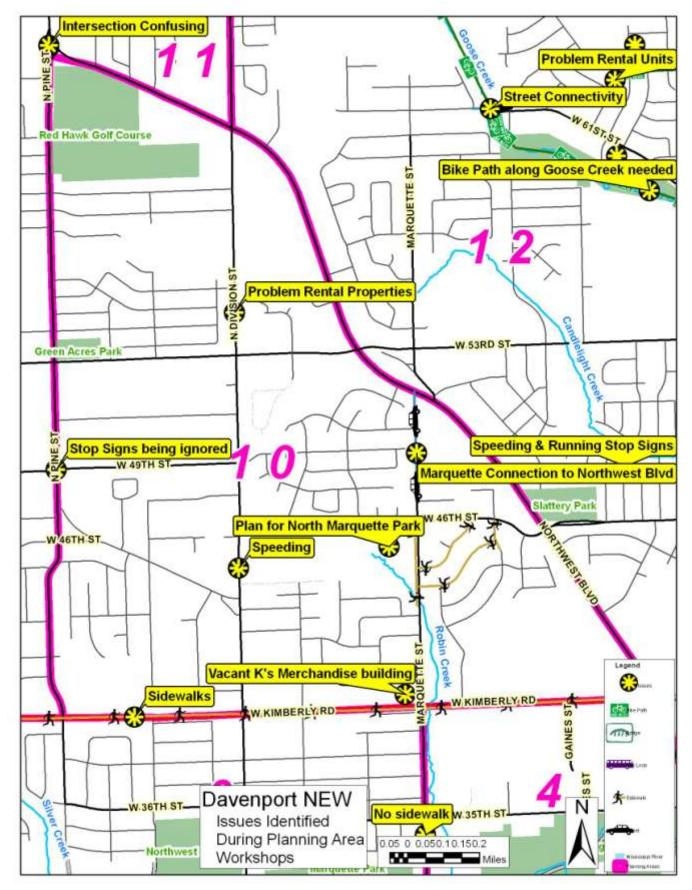


Figure 25: Planning Area 10 NEW Workshop Issues

NEIGHBORHOOD ORGANIZATION AND SAFETY

Need a streetlight on Forest Rd (North of Locust) as the street descends—it's very dark if porch lights aren't on

Blind spot on Middle Road to make left turn on McClellan—there are trees that block traffic Speeding on Forest Road

Lack of lighting on McClellan Blvd

Blind Spot at Fulton and Jersey Ridge

Speeders on Elm (between Belle and Jersey Ridge)

There is a running red light on E Locust between Lorton and Fernwood Ave

On E Dover Ct, parking too close to corners, on Tremont and Rusholme

Eisenhower Elementary—at the school there is a teen party, with sex and drugs after dark

Speeding at Jersey Ridge at E 28th Place and E 29th St

Graffiti at E Forest Rd and E George Washington Blvd

TRANSPORTATION

ADA accessibility to Lindsay Park – wheelchairs

No street light at Forest Rd

Runners on street on E Kimberly Rd.

Jersey Ridge Rd—sidewalks poorly maintained and overgrown w/ vegetation

Ticket or tow the horse trailer at Forest Rd

E 18th St—one sided parking (engineering/safety issue)

Public education campaign about how to run and bike safely

How about alternate parking on city streets during the winter

Tow cars that sit in the same spot for weeks, maybe months, can even see grass growing under the cars Continue bike lane north from Duck Creek along Jersey Ridge

On Jersey Ridge Rd (old bike path worked) needs to be 4 car lanes. Traffic sometimes difficult w/ 2 lanes Needs to be 4 lanes

Keep City walker friendly

Flooding down Lorton

Easy access for crime, jump on bike path

Parking issues when rain flooding

No sidewalks around Duck Creek

On E Central Park Ave, need sidewalk at least on one side

CODE ENFORCEMENT

Drain gutters on McClellan Heights are directed into the storm sewers, what can be done?

Cars parked but never move

Houses vacant

Vacant; E Central and Lorton, NE corner

What can be done to improve the upkeep of rental property?

More sweeps

Unfinished rehab

Solid Waste—people don't know who to call

The truly historic buildings should be protected, use common sense

Old not necessarily HISTORIC

Owner-occupied- no regulation for them like rentals

Longer leaf collection time

Does the leaf collection pay for itself?

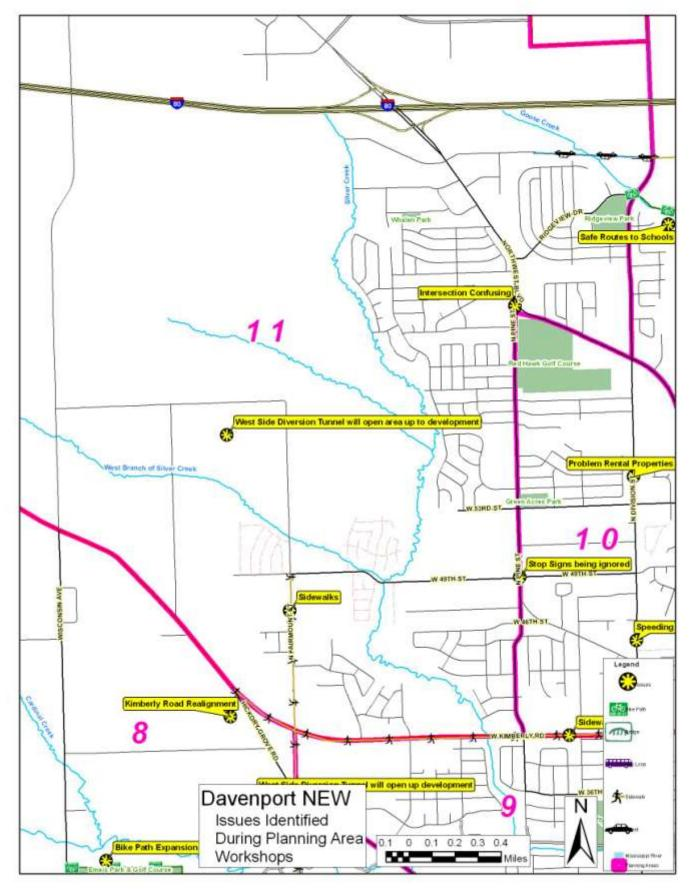


Figure 26: Planning Area 11 NEW Workshop Issues

Some parts of the city have many trees and a lot of leaves—one size does not fit all! Unfinished houses at Lorton and Central Park Loose asphalt around Fernwood and Kenwood Ave (along Locust) Ultimately, land lord responsible for upkeep of rental 2133 Belle- garbage and construction materials left in yard, poor weed control Common sense in designating historic structure- all old is not necessarily historic- 2 new homes on Kenwood were done well to fit into surrounding area Don't punch holes in historic districts unless absolutely necessary. When people buy in historic district they should be informed by the city or real estate firm prior to purchase

PARKS & REC

LINDSAY PARK

No additional parking Keep the park as is Keep baseball and basketball Better Signage Picnic tables overlooking River Add shade/H20 Add restrooms near Channel cat loading area (make them eco friendly, grey water composting toilet)

PROSPECT PARK

Maintain slope with some material Flowers, trees, BEAUTIFY AREA Please fix slide of slope

DUCK CREEK

Improve quality of water in Duck Creek Keep land in Duck Creek open as is, no parking lots etc. Ice skating rink at Duck Creek below tennis courts (bring it back) Paint and maintain Gazebo Electricity at gazebo Keep our fine bike path- trim edges and widen path Restore skiing (tow rope)- north down from the pro shop toward creek, also used for sledding Keep the barricade on Park Rd Picnic tables Ball fields to tennis courts Petersen- someone at head office to answer simple questions When is our park going to be mowed, what day of the week? Neighborhood watch cleans the park and would like to do it just before mowing Public works issue w/ drain tile On Jersey Ridge Rd and E Washington, there is a pool of stagnant water that never used to be there Build up the bike path on Duck Creek, 6-8 inches above the ground Why did we lose ball fields to tennis courts, these courts aren't crowded? Other areas: Information regarding the bike trails and recreation facilities available to the public when renting bikes at Union Station

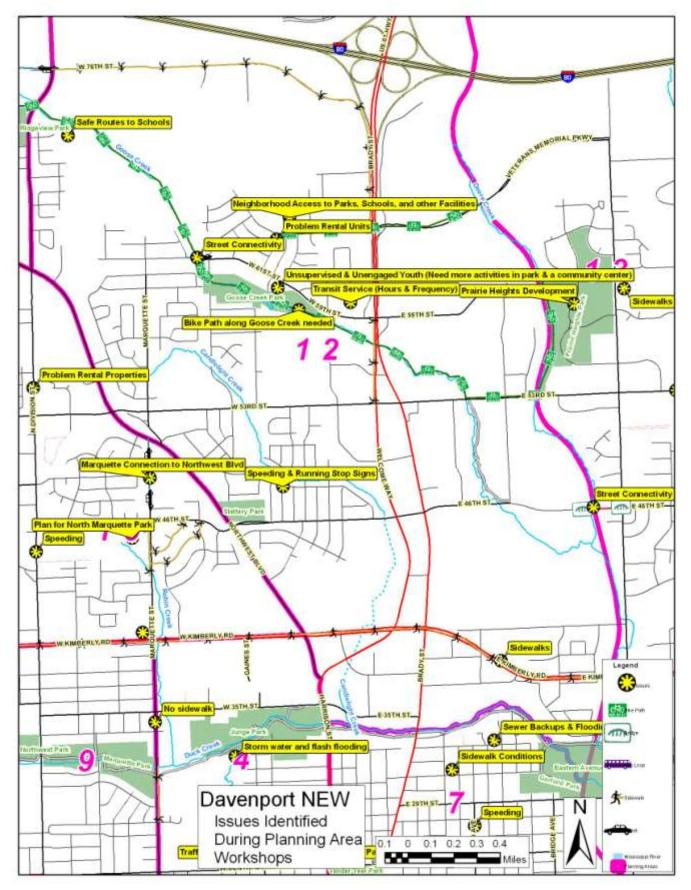


Figure 27: Planning Area 12 NEW Workshop Issues

Centennial Park, Marquette St, beach/bay recreation area Loved Dan Gluba's idea for riverfront Get back papyrus to see and buy

LIBRARY

- Internet- too many clicks, especially through Aquabrowser
- Always find parking and keep 25 feet
- Like children out front
- E-books not fast enough, better the print
- Only reason to go downtown
- Like ability to put items on hold through computer at home
- Liked prite for adult book club in 2009
- Looking forward to Eastern as closer
- Miss A.W. and want Eastern
- How do you notify citizens of programs?
- Want Sunday Hours
- Scattered nights at different locations
- Use Bettendorf because it's closer and better selection than Fairmount
- Parking a problem because parking meters expire while working when doing work and not sure of the time
- Reference staff accommodating
- Use Scott Count online
- Downtown children's library
- Does not like having children's area in front, feel safer in back
- Give S.C. astar and let citizens know to give Davenport local history info\
- Gets too noisy with children out front
- Too far to go downtown
- Seniors can't go downtown
- Expect areas for quiet in library and not finding any
- Like Bettendorf's program for new releases
- Way to provide extra time for education classes
- Bring quilters and book clubs to Eastern
- Attended genealogy night and loved it
- There are good things in Davenport, and the library is one of them
- When I first heard "special collections," I had thought I had to pay and didn't realize all the genealogy and local history it has
- Want more books, materials, just more

PLANNING AREA 7 WORKSHOP COMMENTS

PARKS

Collins House- Program use/adaptation Parking during baseball games @ Garfield Annie Wittenmeyer Like mobile playground at DFD/parks Like park staff on weekends Growth—need new parks

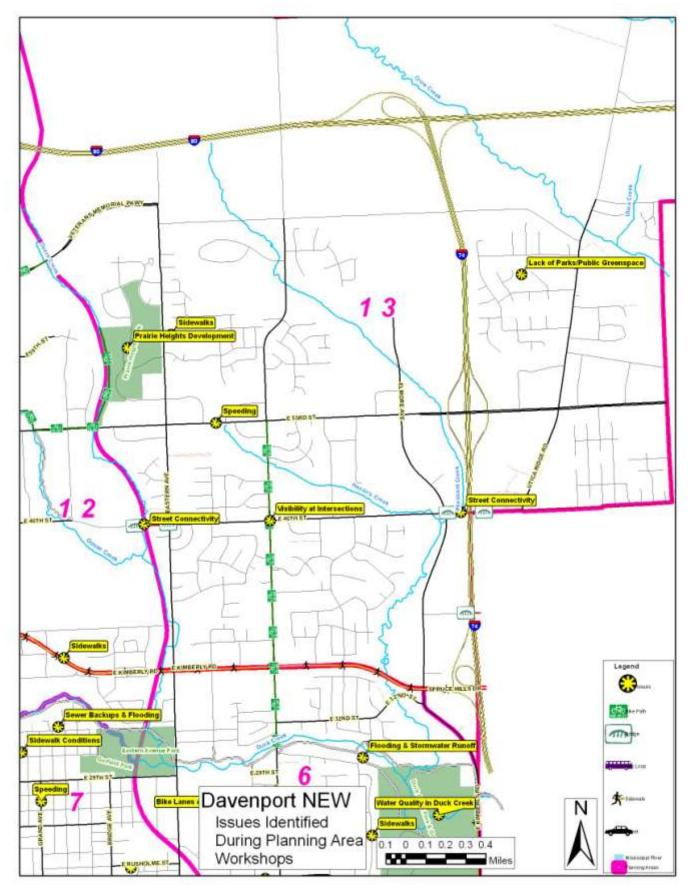


Figure 28: Planning Area 13 NEW Workshop Issues

Like disc golf @ Eastern Ave Credit Island golf course/reuse a concern, nature vs public use Like golf lessons at First Tee Program

LIBRARY

Health literature for city and neighborhoods for prevention and health in neighborhoods

Provide community info Non-fiction books are too old

Don't have books on best seller lists, etc (Kirk Vonnegut)

Ramp up book collection, now if need book go to Bettendorf

Don't let Main suffer because of other branch libraries

Foreign affairs (current) - build up collections

NEIGHBORHOOD ORGANIZING AND SAFETY

Positive Meeting Needs (DPD)

Quick response, wiling to assist and open communication

Adequate number of officers- above and beyond

Great teamwork w/ Wittenmeyer

Great de-escalating techniques

Neighborhood watch in the area of East Vanderveer, things going well, email updates, will notify when issues arise, block parties

issues arise, block parties

Pleased with the amount of patrol officers

Decrease in issues (criminal activities) in ward #5 meetings

ISSUES/CONCERNS

How do we deal w/ "bad apples?"

People are afraid of certain neighbors around College Ave

Iowa St Mart- will it re-open? If so, how can we prevent trouble that presents itself

Possible neighborhood watch (Chris Meyers) in Grand Ct and (Judy Collins- Tremont Ave, 2800) will contact Roy

How do you start a neighborhood watch?

Provide direction

More housing issues discussed in ward 5 meetings

Neighborhood watch inquiry in the area of Rusholme and Esplanade- provide direction/info

TRANSPORTATION

E Rusholme near Genesis, traffic congestion and noise due to buses (5 minute each hour) By Genesis, overflow parking creates litter

Mississippi Ave (between Elm and Lombard) need sidewalk, in poor shape

Lighting is needed at Grand Ct (between Grand Ave and Carey Ave)

Bike racks needed at Iowa and Locust

Increase biking as an official mode, not just a sport or recreation (particularly for health reasons)

E Central Park Ave (between Grand and Arlington) remove parking on north side

PUBLIC WORKS

Tom Byland did great job for city, seen big improvements over last 20 years, love the recycling/compost program

Buy skidsters to open corners that have piled up stuff due to plowing

City should not pay for sidewalks in new commercial sites, should be paid by business Sidewalks should be on both sides of streets Traffic too dangerous for crossing continuously At Bridge ave, snow removal has been really good for last 5 years Like the new garbage cans, seeing less garbage in streets Elm and College Ave- Elm St too narrow, currently allowing parking on both sides, can't get through E Pleasant needs repavement Alley off College Ave needs repavement Alley between Lombard and Elm is full of potholes On Eastern Ave, sewer odor along creek Why Parking on Central Park, road is too narrow Do an excellent job of keeping Central Park clean On Jefferson between Central Park and Columbia, when did cheap sealing twenty-some years ago didn't work out, still have tar come up in hot weather. Citizen has tar all over house

Between 35th and 32nd, stream bank erosion along Duck Creek

PLANNING AREA 8 WORKSHOP COMMENTS

LIBRARY

Would like to have library open 24/7 because he could have a need

Likes that Fairmount has tables available in quiet areas of library, likes to have seating around edge of the library

In Boulder CO, their library allowed them to request items that were mailed to them, they didn't have to go to library to pick up items

Likes when musicians come to library, have musicians play right in the main part of the library, amongst the stacks

Thinks that Fairmount library is an important part of this town

Suggests that the flashing yellow ped crosswalk light at Fairmount be changed to a red light to stop traffic Likes that her library card works at all Quad City libraries

Interested in seeing add'l resources for teens on issues such as culture, race in the workplace, peer pressure, impact of decisions they make, like drugs, sex, hygience, etc.

Loves that the library catalog is available online and that he and his family can reserve items from home and have them held for him

Has used netlibrary to download audiobooks, hopes that technology improves so that when you stop mid-story you can immediately start back up where you left off

Only complaint about Main St library is parking, parking at Fairmount is great

Likes 24/7 drive up book returns

Gets confused about which library is open when

NEIGHBORHOOD ORGANIZING AND SAFETY

Locust & Jenna Dr: duplexes are a concern if not kept up

Utah Ave: no shoulders, could be safer walking, people drive 40-50 mph

Traffic study request and traffic enforcement and a 4 way stop at Utah & Telegraph Road

TRANSPORTATION

St Ambrose parking: nice job! Diversion tunnel: is it needed? N-S connections to Locust Safety on W Locust Tax disparity Like open space Figure out sidewalk issue River Dr median project Need sidewalks on Kimberly Kimberly Rd realignment W 53rd ST extension Trash cans along trail for dog waste Bike trail extension along Duck Creek & Wisc Ave Connection extension of W Central park to Wisc, Emeis View Ct.? W Locust: need sidewalks Locust & Wisc: node not strip Locust & Emerald: ?

Emerald Drive connection to the south

Elsie Ave connect to Waverly Rd



Figure 29: Workshop Participants Discussing Transportation

Staff comment: very low density, lack of connectivity, isolated neighborhoods, opportunites to do it right

PUBLIC WORKS

Extend sidewalk along Locust past Wisc

Bike path from Sunderberg Park to Duck Creek along Wisc not safe, maybe do bike path on creek east of the Villas

PLANNING AREA 9 WORKSHOP COMMENTS

PARKS

Bridge across Duck Creek connecting to George Washington Blvd: needs plywood replaced

LIBRARY

Go to seniors group for a program

Need better hours as work different shifts, therefore go to St Ambrose or Augustana

Won't pay meters for parking; add more parking facilities, two hours free is not sufficient; look at vacant building for parking areas

One step ahead and likes using computer online, i.e. library webpage

No good bus stop at Fairmont, people need to stand on road to wait, during inclement weather, this could be a pool of water or mud

TRANSPORTATION

46th St & Brady: issue with signal timing Alley btw Washington & Fillmore Lane: needs improvements Btw Adams & Williams: school traffic Share the road sign at Washington St blocked by tree Need more public info on Share the Road Skybridge security and walking downtown Bikes on Concord St and connection with Credit Island and the condition of S Concord St Inadequate transit spacing Transit deficiencies, Riverbend transit capacity issues & service United Way 211 program-coordination with city & United Way QC.org Bike lanes & Share the Road are good idea Downtown library needs parking

PUBLIC WORKS

Oak & W 29^{th} : Issue with sump pump discharge

2867 Cedar ST: recurring pothole

Alley btw Washington St & Washington Lane and btw Florence & W Central Park: sanitary/storm runoff W Central Park btw Washington St and Fillmore Lane: hazard for snow removal

Alley btw Washington St & Fillmore Lane and W Central Park & North Lawn: runoff issue, inner section of N Lawn and that alley is built up

Marquette & W Central Park: both lights green at same time and the green arrow is on

PLANNING AREA 10 WORKSHOP COMMENTS

PUBLIC WORKS

Would like to see ways for city to utilize water permeable materials in projects Lots of accidents at N Pine and 49th St—needs a stoplight (Lori 388-6291) W 43rd what is the status of the resurfacing project with eco-friendly features?

TRANSPORTATION

On El Ranchero Dr, Rodeo, W 40th St - no sidewalks present Lambs Lane, half street—never completed On Washington St- access to greenspace Marquette and W 42nd St sidewalks end Few sidewalks in Kimberly Village

PARKS & REC

Parks, what is the plan? Senior Programming

CODE ENFORCEMENT

Over occupancy and yard parking Failure to report problems in fear of retaliation Poor maintenance of apartment complex (Breckenridge) dumpster overflowing, trash scattered Rental properties bring down surrounding property values and the value of life in neighborhood Locate dumpsters such that they are not in main line of view for public and neighborhoods

LIBRARY

Like internet orderings and transfer between branches Book store also like Book mobile needed Shuttle for seniors Eastern is too far to go Computers always busy Like convenience of Fairmount Like book clubs contemporary Questions about homebound service Door approach to Fairmount, not well maintained

NEIGHBORHOOD AND SAFETY

Speeding: 40th and W 49th, Sturdevent, W 45th St Problem rentals at 46th St and Division, Breckenridge, W 42nd St, Need sidewalks on Kimberly, very important!!

PLANNING AREA 11 WORKSHOP COMMENTS

LIBRARY

Bookmobile

No sidewalks from Horizon Homes to library, need transportation from that area, children love library, but have a difficult time getting there

Add classic movies to DVD collection, foreign and independent films. Check Iowa City's collection. Loves Fairmont, likes location, thinks it is a big help for children and families

TRANSPORTATION

Likes that Citibus has extended service to Fairmont Pines, formerly Horizon Homes

PUBLIC WORKS

Not enough public works, would like to see more money spent on the west end Sidewalks along Fairmont St

PLANNING AREA 12 WORKSHOP COMMENTS

PARKS

Goose Creek Pk: trim weeds along creek in park Goose Creek Pk: better drainage in child's play area More activities More organized activities Work with Fillmore – help with Dads club Basketball courts Restrooms Sprinkler park Nice park, bring activities like Soccer league Trim the creek Need more mulch Putting sprinklers in parks? United Neighbors

Please remove concrete across from 407 W 61st

LIBRARY

Switch events from Tues to Weds to accommodate others Bike path from Duck Creek to Eastern library Bookmobile? Do we have one? Work with area schools



Figure 30: Workshop Participants Talking with Parks Staff

Fillmore

Transportation

Community room

Bike path to connect to Goose Creek along Veteran's Memorial Pkway and then down to Eastern library Outreach to Goose Creek Path, including Story Time, crafts, and library card signup Impressed with the number of computers at Fairmont

Videos to promote library, bikepath, etc.

NEIGHBORHOOD ORGANIZING AND SAFETY

Goose Creek Hgts: landlord accountability, security cameras Reconfigure frontage rd at 65th St Main & 67th: feels the need for more services & stores Scott & 65th: needs civic center Connect bike path along Veterans Memorial Pkway & 65th People run red light on Brady & 59th Brady & 59th: traffic backs up during rush hour Speeding along W 59th Stop light at 59th & Brady/Welcome Way Need Goose Creek cleared Need more activities in Goose Creek Pk Speeding along Division north of NW Blvd Need a stop light at 70th & Division Breakins around 67th & Sturdevant W 76th St needs to connect through NW Blvd Speeding problems Kimberly Downs Rd around 35th St

CODE ENFORCEMENT

Garbage dumping in creek 65th & Western – bushes along roads Garages 61st & Scott needs a 4 way stop Stop sign enforcement Landlord issues

TRANSPORTATION

Need sidewalk along Welcome Way btw 59th & 53rd Need sidewalk along NW Blvd and connecting to Goose Creek Pk Need access to Fillmore Elementary Bike path along Veterans Memorial Parkway/W 65th St Need traffic signal actuators at 59^{th &} Welcome Way/Brady Need school access along Eastern Ave south of Kimberly Bus scheduling for Goose Creek Hgts No connection and no sidewalk along Eastern to access Sudlow & pool; dangerous for kids Goose Creek Hgts to Fillmore/Red Hawk: transit access, no connection Transit stops at 6 PM, no access to areas No safe route if kids miss school bus Ice jams on culverts, Goose Creek & 33rd, debris dams UPS road and 76th: dangerous, need sidewalks for kids walking Bike trail – salesmanship, promotion of its development E – W connectors Bus stops for kids, shelter size – 61st & Brown Sidewalk btw Days Inn & Shell Gas station Railroad usage for N-S bike trails Speeding on Division North of NW Blvd Crosswalk access around Ridge View Park

PUBLIC WORKS

Like trash collection system; garbage guys did a great job at Extreme Clean Up; garbage driver picked up garbage in middle of River Drive Need bridge from Public Works to Eastern Would like to have stimulus funds to maintain home, i.e., sidewalk to home Sidewalks need to be cleared along Division north of 59th; majority of sidewalks not being shoveled Large trucks on Division causing vibration: can we have a load limit? Would like a bridge over Goose Creek at 61st 63rd & Sheridan: enforce code requiring us to keep trashcans off curb 61st & Scott: need sidewalk repaired Appomattox & Hoover: bridge sink hole Snow maintenance in only alley in Goose Creek Sidewalks in Goose Creek Hgts Road across Goose Creek to connect us to our schools Streetwork, Western & 63rd: North Division & Kimberly

PLANNING AREA 13 WORKSHOP COMMENTS

LIBRARY

Easy access in manners other than automobiles - sidewalks to sites Evening hours - noon to eight would be great Downtown library should be open every night for the inner city kids Use East-West easement under the power wires to provide for a sidewalk from Jersey Meadows neighborhood to library Want night hours generally Downtown worker would like Main St open 9:00 – 5:30, wants at least half hour after 5 PM when his work day is over Open Main St at nights when there are special events downtown More bluegrass and folk music in collection, who else but the library is going to be a repository for this type of resource, no one else in our community provides this Need an E-W bike path from Goose Creek area to Eastern library Need bike path near 53rd, either North or South side; need to be able to get from N or S side of 53rd on a bike path without having to interact with auto traffic; perhaps at the actual Goose Creek & 53rd intersection, go under the bridge Really excited about new library! Will be handy for us. Wants evening hours at Eastern, at least 7 or 8 PM Computer classes Access to computers Would like public meeting rooms Likes the public rooms at Fairmont

NEIGHBORHOOD ORGANIZING AND SAFETY

Veteran's Memorial Pkway & Jersey Ridge Rd: ped safety issues Windsor Crest Hgts on E 45th St: needs neighborhood watch info Extra patrols needed around Coventry subdivision

TRANSPORTATION

Veteran's Memorial Pkway & Eastern: sight visibility, condition/timing of improvements Parkview Lane & Lille Ln: 24 foot streets, parking on both sides is an issue Eastern at 53rd: median visibility E 46th St & Eastern: need bridge for connection E 53rd St: medians? Bike path Jersey Ridge before 53^{rd} : 45 miles/hr too fast Jersey Ridge & 46th: dangerous, roundabout?, light? Jersey Ridge S of Kimberly: like three lanes 53rd E of Elmore: needs a third lane 46th at Elmore: sight distance/visibility because of the curve E 46th St needs bridge over I-74 E 39th St needs bridge over I-74 53rd & I-74: needs cloverleaf Citywide: Value for taxes/taxes too high Potholes Liquid salt bad Snow removal Maintain service boundaries

Inadequate right of way for street trees Transit needs to run till 9:00 pm

PUBLIC WORKS

Prairie Hghts Park: trail to library 46th & Eastern: need a bridge Recycling, when can we do more than ones and twos? Snow removal: wonderful job last couple years Streetlights on Eastern n of 53rd 46th & Jersey Ridge: needs some sort of traffic control Jersey Ridge S of Kimberly: three lanes are good Trail parallel to Elmore 46th St needs bridge over I 74 Residential areas NE of I 74 & 53rd: need sidewalks



Figure 31: Workshop Participants Browsing Resource Materials

54

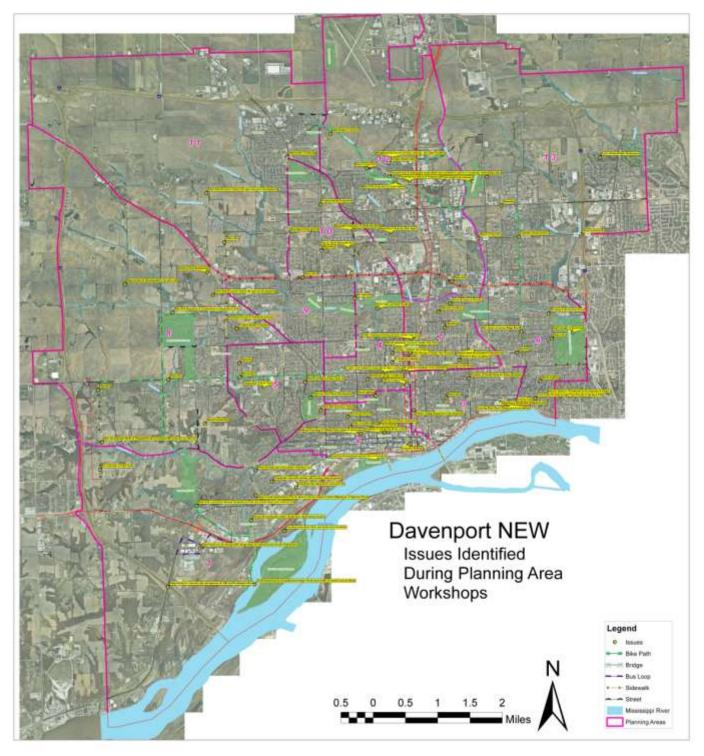


Figure 32: City-wide Workshop Issues